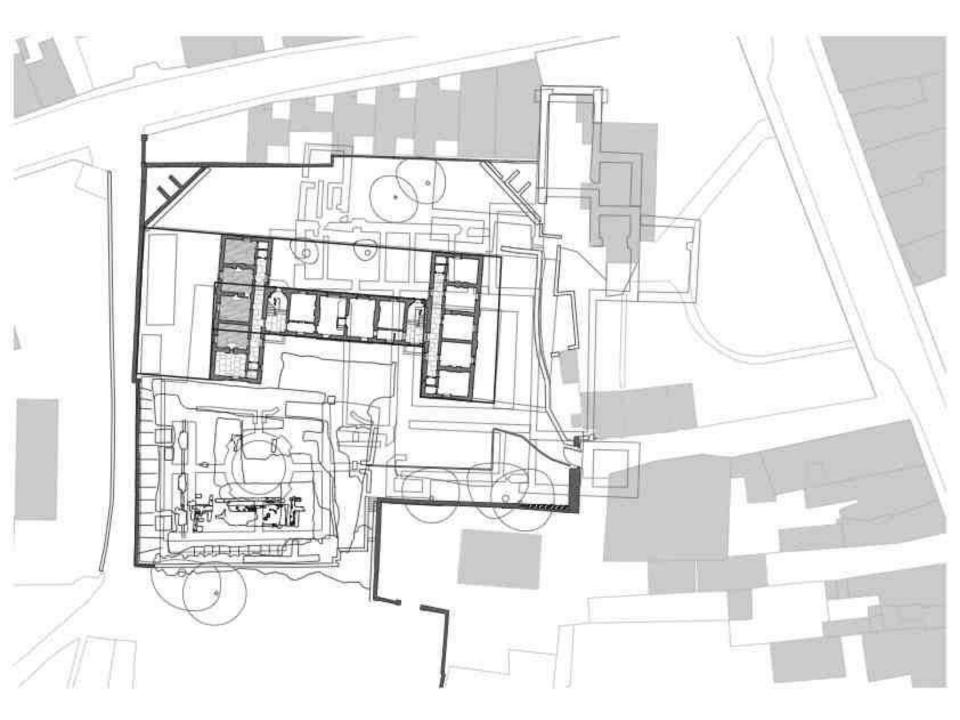
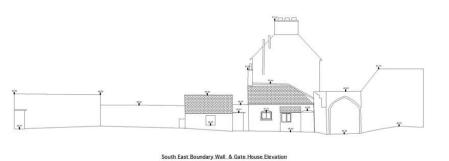
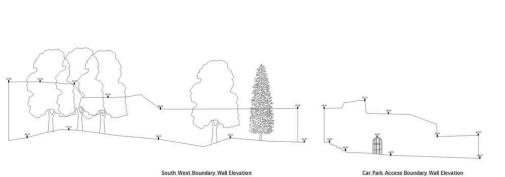


1871 Fig. 11. Overlay of plan of Kells Priory, Co. Kilkenny, with cloister reversed to north, on St John's Priory remains, base map 1871.




































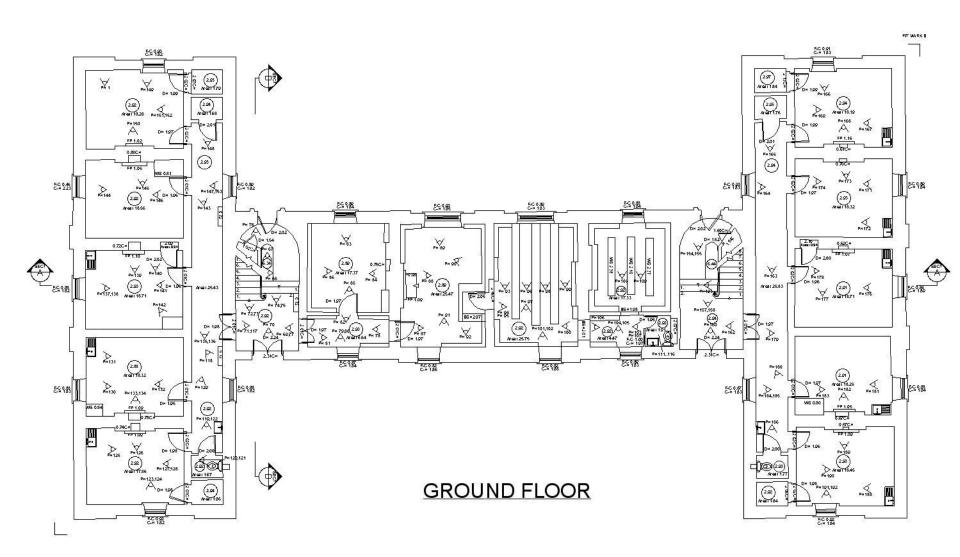













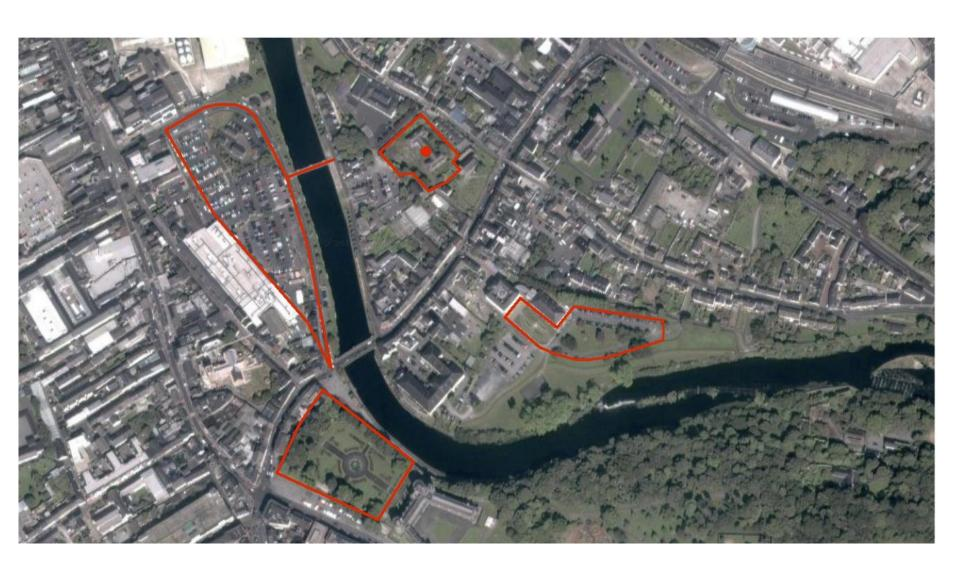














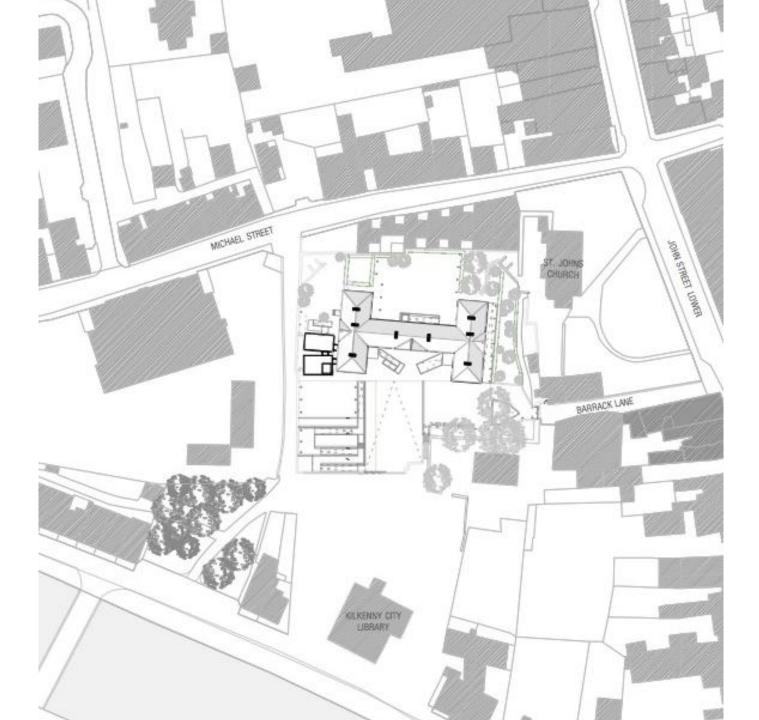




















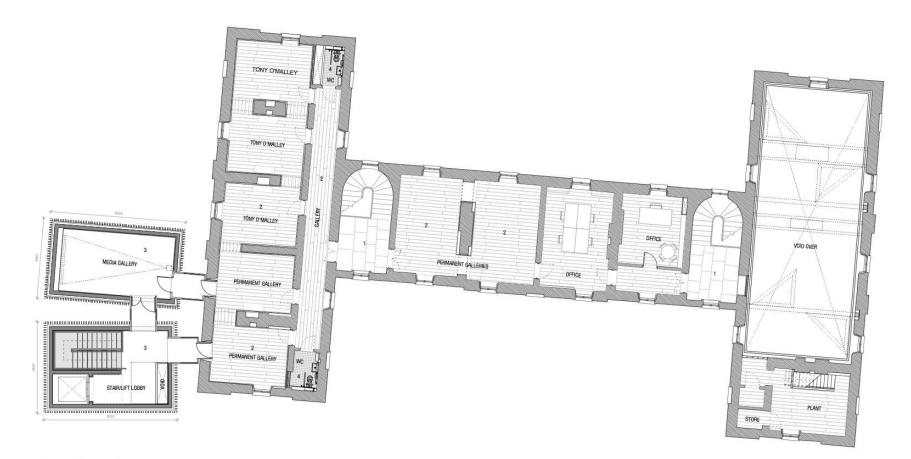




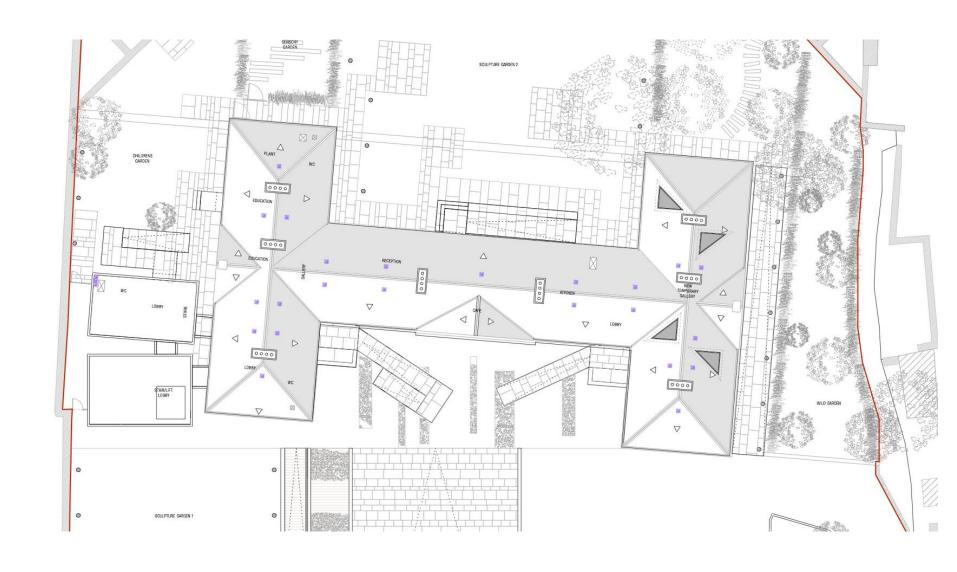





















SECTION A-A 1:200



SECTION B-B 1:200





ELEVATION A-A 1:200



ELEVATION B-81:200

KE

- 1 EXISTING SLATE ROOF TO BE REPAIRED
- 2 EXISTING STONE FACADE TO BE RE-POINTED IN LIME
- 3 COPPER CLADDING TO NEW EXTENSION
- 4 NON-ORIGINAL WINDOWS TO BE REPLACED WITH SLIDING SASH WINDOWS
- 5 GLAZED LINK SPACE

